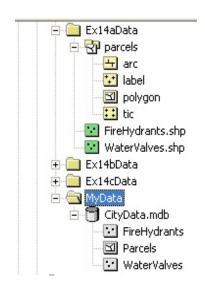
Chapter 14 Building Geodatabases

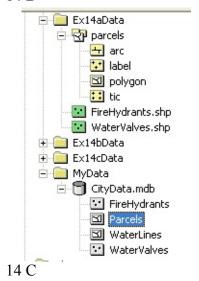
14 A

As you can see on the right in the folder MyData a new Geodatabase has been created its name is CityData.mdb.

It has three feature classes: FirHydrants, Parcels, and WaterValves.



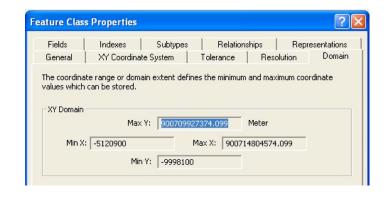
14 B

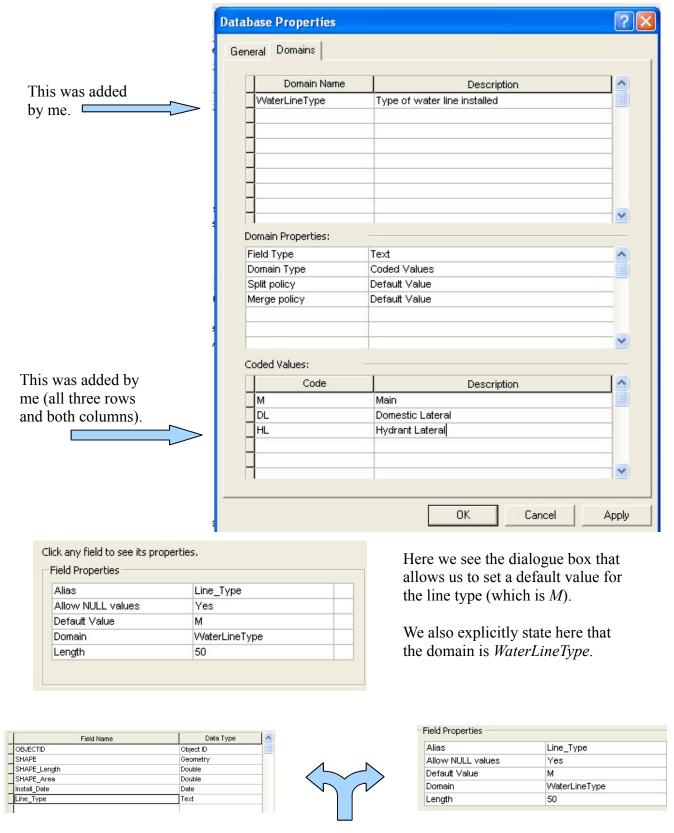


On the left there is a new feature set named "WaterLines."

This is how the Feature Class Properties looked (unlike the book, there are two rows).

I also learned a good lesson in this exercise of ArcCatalog, that is to use the *Refresh* command under View (or F5).





It is interesting to note here that Filed Properties would not show up until Line Type was clicked on the Database Properties menu.